COMMUNITY NAME	COMMUNITY NUMBER	LOCATED ON PANELS	INITIAL NFIP MAP DATE	INITIAL FIRM DATE	MOST RECENT FIRM PANEL DATE	
BENICIA, CITY OF	060368	0630, 0633, 0634, 0635, 0641, 0642, 0653, 0675	MARCH 15, 1974	MAY 31, 1977		
DIXON, CITY OF	060369	0200	MARCH 15, 1974	MAY 19, 1981	AUGUST 2, 2012	
FAIRFIELD, CITY OF	060370	0262, 0264, 0266, 0267, 0268, 0269, 0286*, 0287, 0288, 0289, 0431, 0432, 0433*, 0434, 0445, 0451, 0452, 0453, 0454, 0456, 0475	OCTOBER 18, 1974 JULY 5, 1984		MAY 4, 2009	
RIO VISTA, CITY OF	060371	0530, 0535, 0537, 0539, 0540, 0541, 0543*	MAY 17, 1974	MAY 19, 1981	MAY 4, 2009	
SOLANO COUNTY (UNINCORPORATED AREAS)	060631	0025, 0050, 0075, 0100, 0125*, 0144, 0150, 0153, 0154, 0158, 0161, 0162, 0163, 0164, 0166, 0167, 0168, 0169, 0175, 0200, 0225, 0230, 0234, 0235*, 0240, 0241, 0242, 0243, 0244, 0255*, 0256*, 0257, 0258*, 0259, 0261, 0262, 0263, 0264, 0266, 0267, 0268, 0269, 0276, 0278, 0279, 0281, 0282, 0283, 0284, 0286*, 0287, 0288, 0289, 0295, 0320, 0325, 0330, 0335, 0340, 0345, 0355, 0365, 0395*, 0415*, 0420, 0430*, 0431, 0432, 0433*, 0434, 0440, 0445, 0451, 0452, 0453, 0454, 0456, 0457, 0475, 0476, 0500, 0525, 0530, 0535, 0537, 0539, 0540, 0541, 0545, 0555, 0585*, 0605, 0610, 0620*, 0630, 0633, 0634, 0635, 0640, 0641, 0642, 0653, 0675, 0700, 0705, 0710, 0715*, 0720*, 0730	FEBRUARY 14, 1978	AUGUST 2, 1982		
SUISUN CITY, CITY OF	060372	0268, 0269, 0288, 0456, 0457, 0476	MARCH 22, 1974	JUNE 1, 1982	MAY 4, 2009	
VACAVILLE, CITY OF	060373	0144, 0162, 0163, 0164, 0166, 0167, 0168, 0169, 0257, 0258*, 0259, 0267, 0276, 0277, 0278, 0279, 0281, 0282, 0283, 0284, 0286*	MAY 17, 1974	AUGUST 2, 1982	AUGUST 2, 2012	
VALLEJO, CITY OF	060374	0420, 0440, 0445, 0610, 0630, 0633, 0635, 0640	JULY 19, 1974	OCTOBER 17, 1978		
*Panel Not Printed						

and incorporated Areas											
Panel	Effective Date	Panel	Effective Date	Panel	Effective Date	Panel	Effective Date				
0025E	May 4, 2009	0261E	May 4, 2009	0431E	May 4, 2009	0640E	May 4, 2009				
0050E	May 4, 2009	0262E	May 4, 2009	0432E	May 4, 2009	0641E	May 4, 2009				
0075E	May 4, 2009	0263E	May 4, 2009	0434E	May 4, 2009	0642E	May 4, 2009				
0100E	May 4, 2009	0264E	May 4, 2009	0440F		0653E	May 4, 2009				
0144E	May 4, 2009	0266E	May 4, 2009	0445E	May 4, 2009	0675E	May 4, 2009				
0150E	May 4, 2009	0267E	May 4, 2009	0451E	May 4, 2009	0700E	May 4, 2009				
0153F	August 2, 2012	0268E	May 4, 2009	0452E	May 4, 2009	0705E	May 4, 2009				
0154F	August 2, 2012	0269E	May 4, 2009	0453E	May 4, 2009	0710E	May 4, 2009				
0158F	August 2, 2012	0276E	May 4, 2009	0454E	May 4, 2009	0730E	May 4, 2009				
0161F	August 2, 2012	0277E	May 4, 2009	0456E	May 4, 2009						
0162F	August 2, 2012	0278E	May 4, 2009	0457E	May 4, 2009						
0163E	May 4, 2009	0279E	May 4, 2009	0475E	May 4, 2009						
0164E	May 4, 2009	0281E	May 4, 2009	0476E	May 4, 2009						
0166F	August 2, 2012	0282E	May 4, 2009	0500E	May 4, 2009						
0167F	August 2, 2012	0283E	May 4, 2009	0525E	May 4, 2009						
0168E	May 4, 2009	0284E	May 4, 2009	0530E	May 4, 2009						
0169E	May 4, 2009	0287E	May 4, 2009	0535E	May 4, 2009						
0175F	August 2, 2012	0288E	May 4, 2009	0537E	May 4, 2009						
0200F	August 2, 2012	0289E	May 4, 2009	0539E	May 4, 2009						
0225E	May 4, 2009	0295E	May 4, 2009	0540E	May 4, 2009						
0230E	May 4, 2009	0320E	May 4, 2009	0541E	May 4, 2009						
0234E	May 4, 2009	0325E	May 4, 2009	0545E	May 4, 2009						

NOTE TO USER

May 4, 2009

May 4, 2009

May 4, 2009

May 4, 2009

0365E May 4, 2009

355F

0420E

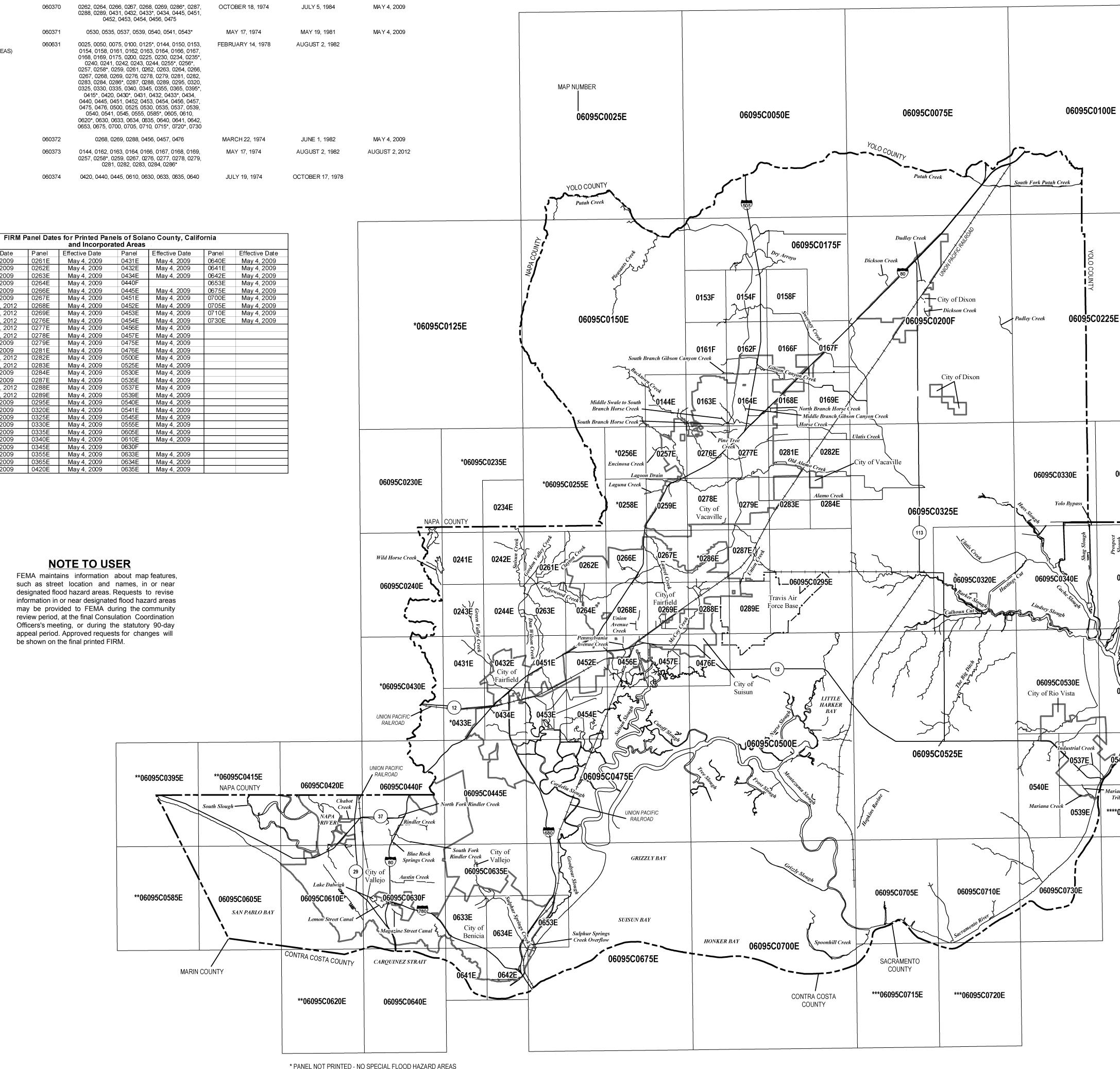
May 4, 2

May 4, 20

May 4, 2009

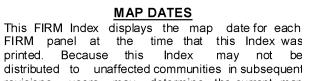
Mav 4, 2009

FEMA maintains information about map features, such as street location and names, in or near designated flood hazard areas. Requests to revise information in or near designated flood hazard areas may be provided to FEMA during the community review period, at the final Consulation Coordination Officers's meeting, or during the statutory 90-day appeal period. Approved requests for changes will be shown on the final printed FIRM.



* PANEL NOT PRINTED - NO SPECIAL FLOOD HAZARD AREAS ** PANEL NOT PRINTED - AREA ALL WITHIN ZONE A

*** PANEL NOT PRINTED - AREA ALL OPEN WATER - ZONE AE (EL 8) **** PANEL NOT PRINTED - AREA ALL OPEN WATER - ZONE AE (EL 9)



FIRM panel at the time that this Index was printed. Because this Index may not be distributed to unaffected communities in subsequent revisions, users may determine the current map date for each FIRM panel by visiting the FEMA Map Service Center (MSC) website at http://www.msc.fema.gov, or by calling the FEMA Map Information eXchange (FMIX) at 1-877-336-2627.

Communities annexing land on adjacent FIRM panels must obtain a current copy of the adjacent panel as well as the current FIRM Index. These may be ordered directly from the Map Service Center at the website listed above.

NOTE TO USER Future revisions to this FIRM Index will only be issued to communities that are located on FIRM panels being revised. This FIRM Index therefore remains valid for FIRM panels dated earlier. Please refer to the "MOST RECENT FIRM PANEL DATE" column in the Listing of <u>Communities</u> table to determine the most recent FIRM Index date for each community.

MAP REPOSITORIES (Maps available for reference only, not for distribution.)

BENICIA, CITY OF Building Inspection 250 East L Street Benicia, California 94510

DIXON, CITY OF Engineering 600 East A Street Dixon, California 95620

FAIRFIELD, CITY OF Public Works Department 1000 Webster Street Fairfield, California 94533

RIO VISTA, CITY OF Building 1 Main Street Rio Vista, California 94571

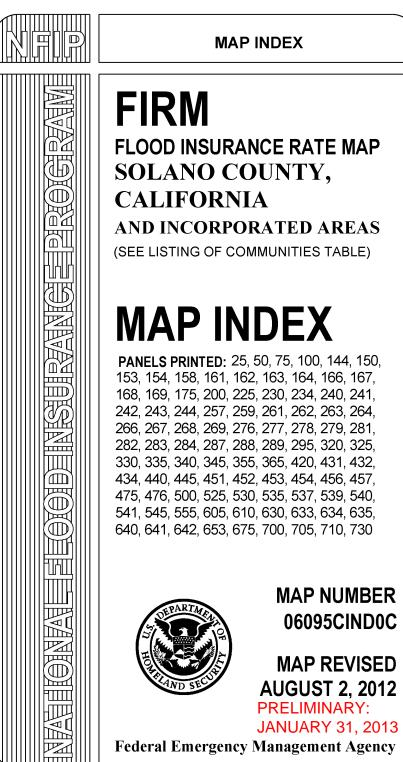
SOLANO COUNTY (UNINCORPORATED AREAS) Public Works Department 675 Texas Street, Suite 5500 Fairfield, California 94544

SUISUN, CITY OF Public Works Department 701 Civic Center Boulevard Suisun City, California 94585

VACAVILLE, CITY OF Planning and Engineering 650 Merchant Street Vacaville, California 95688

VALLEJO, CITY OF Public Works 555 Santa Clara Street Vallejo, California 94590





MAP INDEX

FLOOD INSURANCE RATE MAP SOLANO COUNTY, CALIFORNIA

AND INCORPORATED AREAS (SEE LISTING OF COMMUNITIES TABLE)

MAP INDEX



MAP NUMBER 06095CIND0C

MAP REVISED AUGUST 2, 2012 PRELIMINARY JANUARY 31, 2013

06095C0335E 06095C0355E Sacramento River Deep Water Ship Channel YOLO COUNTY SACRAMENTO COUNTY 06095C0365E 06095C0345E Taylor Slough 06095C0555E 06095C0535E M0541F 0545E Mariana Creek Tributary ****0543E